



TABLE OF CONTENTS

00

	INTRODUCTION	4	
	EMERGENCY MANAGEMENT TEAM	6	
1	IMPORTANT NUMBERS/WEBSITES	8	
0 11	WHAT YOU NEED TO KNOW	10	Emangan
_	BE PREPARED	14	Emergency Managment
0	SHELTERS/EVACUATION	21	
	FINAL PREPARATIONS	26	
00	AFTER THE STORM	28	
	GAMES	32	





INTRODUCTION

(





The Okaloosa County Hurricane Guide is a comprehensive source for keeping your family, friends, neighbors and coworkers safe in the event of a severe weather event. Tropical weather is one of the most serious natural threats our County may face.

The content in this hurricane guide has been curated from content found at AlertOkaloosa.com and MyOkaloosa. com, specifically from the Emergency Management Division of Okaloosa County Public Safety.

We trust you find this guide helpful for preparing your household long before a storm threatens.

While we always hope for the ideal situation of no tropical weather, we prepare, plan and practice emergency operations plans regularly. We hope you find our tips and resources helpful in providing peace of mind before, during and after the storm. Prepare, don't panic.

In years past, Florida's Governor has declared a tax-free holiday on hurricane preparedness supplies. Take advantage of the tax-free holiday and create an inventory by planning an annual disaster supply trip to your local hardware, grocery or home goods retailer. With a little advance planning, this guide will help you remain cognizant and confident in guiding your family, friends, neighbors and co-workers through the storm.

In the aftermath of any storm, the Okaloosa County Emergency Response Team will be out clearing the streets, helping to restore affected services and checking on you. There are heroes amongst us, shouldering the storm together as a community of one. They will be wearing Sheriff's green, Okaloosa hardhats, steel-toe boots and fluorescent vests. We're in this together.

For feedback or suggestions to improve this guide, please email our Public Information Office at OCPIO@myokaloosa.com. My team will be happy to consider feedback for future publications. Thank you again for taking an active role in protecting life and property in the event of a storm.

- JOHN HOFSTAD OKALOOSA COUNTY ADMINISTRATOR Sign up for local weather alerts

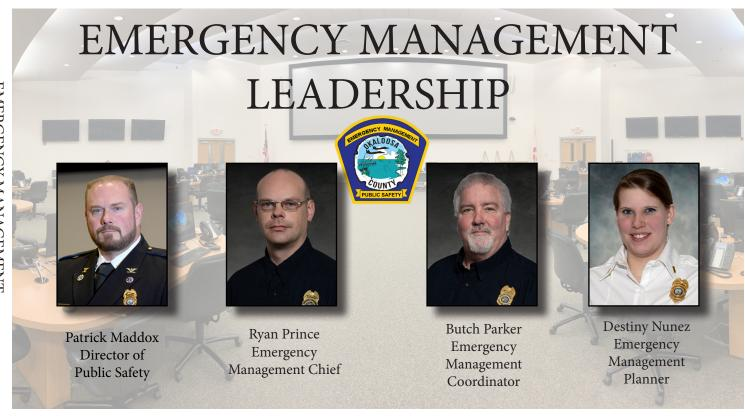




5

HurricanGuide2024.indd 5 2/29/2024 10:19:18 AM





Okaloosa County Emergency Management is a division of The Department of Public Safety under the authority and supervision of the Board of County Commissioners.

The division ensures the County is ready to respond to all man made or natural disasters. Staff work year-round, participating in training exercises, emergency response simulations and continuing education.

Emergency Management will activate the Emergency Operations Center (EOC) in the event of an emergency, such as an approaching hurricane or storm. The EOC is located on the campus of Northwest Florida State College in Niceville and serves as a operations hub for public safety personnel. The EOC and adjacent arena can withstand hurricane-force winds associated with a category-5 storm.



HurricanGuide2024.indd 7 2/29/2024 10:19:25 AM

STAY INFORMED

Text "OKALOOSAFL" to 888777 to anonymously sign up for Emergency Notifications or visit myokaloosa.com/ps/alert

Official information during a storm is shared by the County Public Information Officer (PIO) and is disseminated to the media as well as on the County website myokaloosa.com. The PIO will also share the information on County social media platforms such as the the Facebook page at facebook.com/OkaloosaCounty.

Make sure you have mutiple ways to get the latest information. This can include social media, an NOAA weather radio, television programming, news websites and even word of mouth by talking with your neighbors.



IMPORTANT NUMBERS/WEBSITES

CITIZENS INFORMATION LINE

850-609-7000 OR 311

BOARD OF COUNTY COMMISSIONERS

850-651-7515

BUILDING INSPECTION/CODE

850-651-7180

DEPT. OF CHILDREN/FAMILIES

850-595-8200

LAW ENFORCEMENT (NON EMERGENCY)

850-651-7400

DEPT. OF ENVIRONMENTAL PROTECTION

850-245-2118

FLORIDA DEPT. OF TRANSPORTATION

850-981-3000

FLORIDA DEPT. OF HEALTH

850-833-9240

ANIMAL CONTROL


850-243-1525

ATTORNEY GENERAL (FRAUD/GOUGING)

866-966-7226

OKALOOSA PUBLIC SAFETY

850-651-7150



9

HurricanGuide2024.indd 9 2/29/2024 10:19:26 AM



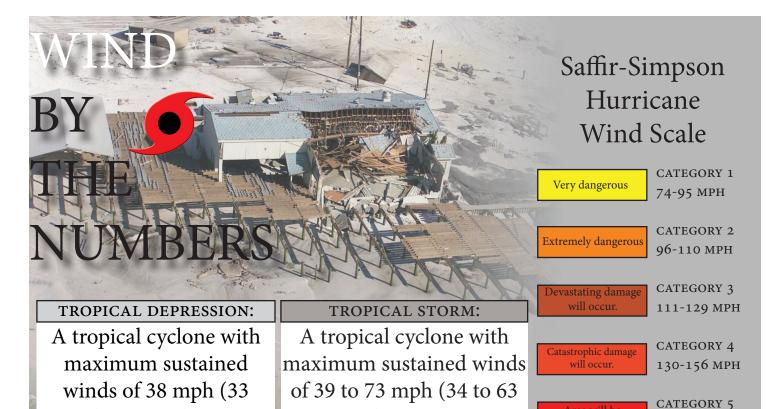


Storm Names

Since 1953, Atlantic tropical storms had been named from lists originated by the National Hurricane Center. They are now maintained and updated through a strict procedure by an international committee of the World Meteorological Organization. The lists below are used in rotation and recycled every six years. The only time that there is a change in the list is if a storm is so deadly or costly that the future use of its name for a different storm would be inappropriate for reasons of sensitivity.

2023		2024		202	2025		2026		2027	
Arlene	Lee	Alberto	Leslie	Andrea	Lorenzo	Arthur	Leah	Ana	Larry	
Bret	Margot	Beryl	Milton	Barry	Melissa	Bertha	Marco	Bill	Mindy	
Cindy	Nigel	Chris	Nadine	Chantal	Nestor	Cristobal	Nana	Claudette	Nicholas	
Don	Ophelia	Debby	Oscar	Dexter	Olga	Dolly	Omar	Danny	Odette	
Emily	Philippe	Ernesto	Patty	Erin	Pablo	Edouard	Paulette	Elsa	Peter	
Franklin	Rina	Francine	Rafael	Fernand	Rebekah	Fay	Rene	Fred	Rose	
Gert	Sean	Gordon	Sara	Gabrielle	Sebastien	Gonzalo	Sally	Grace	Sam	
Harold	Tammy	Helene	Tony	Humberto	Tanya	Hanna	Teddy	Henri	Teresa	
Idalia	Vince	Isaac	Valerie	Imelda	Van	Isaias	Vicky	Imani	Victor	
Jose	Whitney	Joyce	William	Jerry	Wendy	Josephine	Wilfred	Julian	Wanda	
Katia		Kirk		Karen		Kyle		Kate		

157+ MPH



HurricanGuide2024.indd 11 2/29/2024 10:19:28 AM

knots).

knots) or less.

BRIDGE CLOSURES:

When sustained winds reach 40 mph, Florida
Department of Transportation and local law
enforcement determine whether
to close a bridge to traffic.



Sign up for local traffic alerts

WIND CONTINUED...



WATCHES & WARNINGS

WATCH

An announcement that hurricane conditions (sustained winds of 74 mph or higher) are POSSIBLE within the specified coastal area. The watch is issued 48 HOURS in advance of the anticipated onset of tropical force winds because hurricane preparedness actions become very difficult once winds reach tropical force.

WARNING

An announcement that hurricane conditions (sustained winds of 74 mph or higher) are EXPECTED within the specified coastal area. The watch is issued 36 HOURS in advance of the anticipated onset of tropical force winds because hurricane preparedness actions become very difficult once winds reach tropical force.

13

2/29/2024 10:19:30 AM



HurricanGuide2024.indd 13

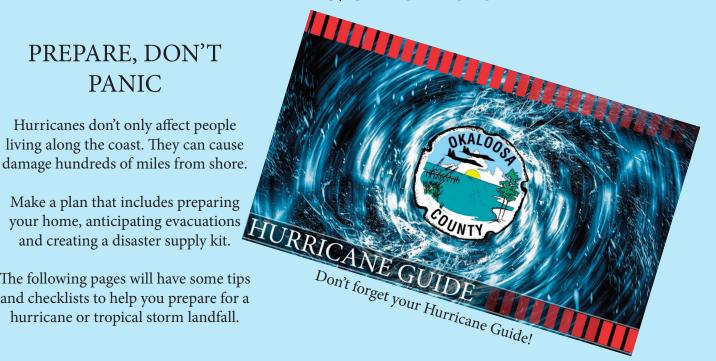




PREPARE, DON'T **PANIC**

Hurricanes don't only affect people living along the coast. They can cause damage hundreds of miles from shore.

The following pages will have some tips and checklists to help you prepare for a hurricane or tropical storm landfall.



(



Important Documents DISASTER SUPPLY CHECKLIST Insurance cards **Food and Water Pet Care Items** General Medical records Banking information Pet food and water to last Food Two week minimum supply Credit card numbers at least 7 days of medication, regularly Nonperishable packaged or Proper identification canned food and beverages, used medical supplies, and Copies of social security snack foods, juices, baby Medical records/microchip a list of allergies cards food, and any special dietary information A list of the style, serial Copies of birth and/or items to last at least 7 days A carrier or cage number, and manufacturer marriage certificates Water information of required Muzzle and leash 1 gallon per person per day Other personal documents medical devices Water and food bowls **Batteries** Non-electric can opener Set of car, house, and office Medications kevs Paper plates Flashlights Supplies for your service Service animal I.D., Do not use candles animal **Napkins** veterinary records, and proof NOAA Weather Radio Plastic cups of ownership Battery operated or hand Utensils cranked Information about where you Clothing receive medication, the Cash Banks and ATMs may not name of the drug, and Rain gear such as jackets, be available after a storm dosage Vehicle hats, umbrellas and rain Cell phone chargers Copy of Will boots Books, games, puzzles or Keep your motor vehicle Sturdy shoes or boots and *Items should be kept in a water other activities for children tanks filled with gasoline work gloves proof container

15

HurricanGuide2024.indd 15 2/29/2024 10:19:33 AM









PLANNING FOR SPECIAL NEEDS

Infants, eldery and people with special needs may need additional support.

- Have at least a three-day supply of medical supplies. (oxygen, medication, etc.)
- For medical equipment that relies on electricity, obtain a backup power source like an extra battery (with charger) or generator
- Keep a copy of your medical records in your hurricane kit
- Join the State of Florida Special Needs Registry at https:// snr.flhealthresponse.com

First Aid

- First Aid Manual
- Sterile adhesive bandages of different sizes
- Sterile gauze pads
- Hypoallergenic adhesive
- Triangular bandages
- Scissors
- Tweezers
 - Sewing needle
- Moistened towellettes
- Antiseptic
- Disenfectant wipes
- Hand sanitizer
- Thermometer
- Tube of petroleum jelly
- Safety pins
- Soap
- Latex gloves
- Sunscreen
- Aspirin or other pain reliever
- Anti-diarrheal medicine
- Antacid
- Laxative
- Cotton balls
- Q-tips



PREPARE YOUR HOME

- Clear your yard. Make sure there's nothing that could blow around during the storm and damage your home. Move bikes, lawn furniture, grills, propane tanks, and building material inside or under shelter.
- Cover up windows and doors. Use storm shutters or nail pieces of plywood to the outside window frames to protect your windows. This can help keep you safe from pieces of shattered glass.
- Be ready to turn off your power. If you see flooding, downed power lines, or you have to leave your home, switch your power off.
- Fill clean water containers with drinking water. You'll want to do this in case you lose your water supply during the storm. You can also fill up your sinks and bathtubs with water for washing.
- Check your carbon monoxide (CO) detector's battery to prevent CO poisoning.

BE PRE



Homeowners should make sure they have insurance before hurricane season (begins June 1). Flood insurance is usually purchased separately from the regular policy. Check your documents before the season begins. Take photos or video of the inside of your home and place the image/video files on an appropriate storage device to be placed in your hurricane disaster kit along with your insurance documents.



FLOOD ZONE/EVACUATION INFO



RENTERS

Renters can purchase renter's insurance to protect their belongings inside the unit. Talk with your landlord about what their plans are to protect the property. Acquire contact information for the landlord and a neighor in the event you evacuate. Know if you are in a flood zone or not

FLOOD ZONE INFORMATION: http://webgis.myokaloosa.com/webgis/





POOL TIPS

Here are some tips to protect your pool when a storm is approaching.

- Do not lower the level of the water in the pool or drain it. Allow the pool to overflow. This keeps it from being forced out of the ground due to a high-water table.
- Turn off any electricity to the pool. If your pump is exposed, remove the motor and store it in a safe, dry place.
- You can add extra chlorine to the pool to prevent contamination. This can be used to clean clothes or flush toilets in an emergency. DO NOT DRINK POOL WATER.



GENERATOR TIPS

Generators can be a useful tool after a storm. To use it safely, make sure you follow these tips.

- Do not operate a generator indoors
- Keep a carbon monoxide detector on hand
- Keep extra gas stored in a safe place
- Before filling a genertor, turn it off
- Use an outdoor-rated extension cord

19

HurricanGuide2024.indd 19 2/29/2024 10:19:38 AM





PREVENTING DAMAGE



Wind can be a dangerous aspect of storms. Make sure you inspect your trees each year and learn about the species and if there is a possibility of it becoming a hazard to you and your home in the event of a hurricane or tropical storm. Sand and live oak trees, as well as sabal palms and southern magnolia trees are resistent to wind that may accompany a storm. You should learn about possible vulnerabilities to your home. Your roof, garage door and entry ways can all be reinforced or protected from wind damage.



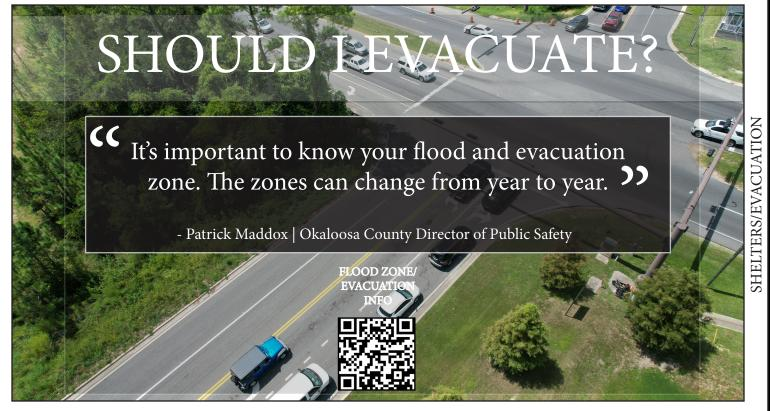
Do you own a boat or other watercraft?

If possible, remove the boat from the water prior to a storm's arrival. If your boat is too large or you are not able to remove it from the water, move it to a protected harbor before the storm arrives. Double up on mooring lines and secure hatches and portals on the vessel. Take down masts from sailboats and remove all loose items from the deck.



HurricanGuide2024.indd 20





SHELTERS/EVACUATION Make your plan before hurricane season begins

When you leave, do not go too far away. Stay as close as you can without being in danger of storm impact

Make sure you keep at least a half a tank of gas in your car during summer months and bring a car charger for your phone

Alert friends and family of where you are going

FLOOD ZONE/ **EVACUATION INFO**





MANDATORY EVACUATIONS

A mandatory evacuation means residents in a specific zone must evacuate the area of danger. It is unwise to stay at home during a mandatory evacuation. Access to areas under this order may be restricted for a period of time after the storm passes. Shelters will open during a mandatory evacuation and traffic control measures will be put into place.

RECOMMENDED EVACUATION

Residents and visitors are encouraged to seek refuge with family or friends who do not live inside the evacuation zone.

****If you live in a mobile home or manufactured home, you should ALWAYS evacuate***

SHELTER LOCATIONS

- Antioch Elementary School 4700 Whitehurst Ln, Crestview, FL 32536
- Baker School 1369 14th St, Baker, FL 32531
- Davidson Middle School 6261 Old Bethel Rd, Crestview, FL 32536
- Kenwood Elementary School 15 Eagle St NE, Fort Walton Beach, FL 32547
- Raider Arena (Northwest Florida State College) 100 E College Blvd, Niceville, FL 32578
- Riverside Elementary School 3400 E Redstone Ave, Crestview, FL 32539
- Shoal River Middle School
 3200 E Redstone Ave, Crestview, FL 32539

Note: Shelter openings vary. Check local information sources to determine which ones are open or call 850.609.7000.

SHELTERS

If evacuations are necessary, shelters will open to acommodate the population of evacuated. It is recommended that other arrangments be made with a friend or a relative who lives in a well-constructed home, out of the evacuation area and properly protected to withstand hurricane-force winds. You will be more comfortable and feel less crowded among friends.



23

HurricanGuide2024.indd 23 2/29/2024 10:19:43 AM



WHAT TO BRING TO A SHELTER

- CLOTHES
- RAIN GEAR
- TOILETRIES
- SLEPING BAG
- IDENTIFICATION
- PRESCRIPTIONS
- ENTERTAINMENT (WITH CHARGERS)
- SPECIAL DIETARY NEEDS
- INSURANCE CARDS

DO NOT BRING:

- WEAPONS
- ALCOHOL/ILLEGAL DRUGS

NEED A RIDE? -IF YOU NEED A RIDE TO THE SHELTER YOU MAY SCHEDULE A TIME BEFORE THE STORM BY CALLING EC RIDER AT 850-833-9168



PETS



Make sure you have a plan for your pets when you evacuate. Take them with you and DO NOT leave them behind. Pet abandoment is illegal and if they are left on their own they could die of starvation, eat contaminated food or water or could be eaten by predators.

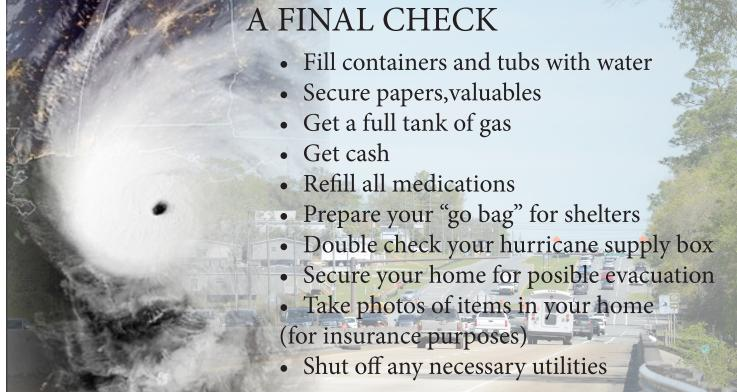
Okaloosa County has pet-friendly shelters, but that does not mean you will be able to keep your pet with you while you are at the shelter. The Panhandle Animal Welfare Society will check your pet in and take it to the pet shelter area until you check out. Exotic pets are not allowed.

After the storm, please keep your pet on a leash and avoid downed power lines. Your pet may be disoriented if landmarks or streets have been altered by storm damage.

25

HurricanGuide2024.indd 25 2/29/2024 10:19:45 AM









SAND BAGS

If flooding is imminent, Okaloosa County will make sandbags available to north and south County residents.

- North: Public Works yard at 1759 S. Ferdon Blvd.
- South: 714 Essex Rd in Ocean-City Wright area

BEACH SAFETY

Our Beach Safety Division will assess water conditions for rip currents and take neccessary action to keep swimmers out of the water to maintain their safety. When double red flags are flying, that means the water is closed to swimmers.



27

HurricanGuide2024.indd 27 2/29/2024 10:19:48 AM



After the storm, wait until the area is declared safe before going outdoors. Stay off area roads unless absolutely necessary. Avoid downed powerlines and flooded roads. Emergency Management crews will work to clear roads but some may be closed for your protection.

If you evacuated, wait until authorities indicate that it is safe to go home. When you arrive back at home, check on any neighbors that stayed behind. Then assess any damage to your home and take photos of the damage to send to your insurance company.

Remember, when traffic signals are out, intersections should be treated as four-way stops.

Be cautious as you enter your home. Do not light a flame and check local media for any boil water notices.





Water may become unsafe to drink from your tap after the storm. If water is contaminated or a boil water notice is issued, you will need to treat the water to make it safe for drinking.

- BOILING: Strain water through coffee filter or cheese cloth to remove particals. Bring water to a rolling boil for at least three minutes, then cool and place into a clean container.
- BLEACH: If no other treatments are available, you can use bleach to treat contaminated water. Again, strain dirty water through a coffee filter or cheese cloth. Then pour 1/8 teaspoon or 16 drops of pure, unscented bleach into a gallon size container filled with water. Shake the container and let it stand for at least 30 minutes. DO NOT put too much bleach in the water. Too much bleach can be hazardous to your health. After 30 minutes the water should be safe to drink. If it is still cloudy, add another dose of bleach. When you are ready to drink the water, flip the container upside down and gently unscrew the cap so as to allow a little of the treated water to flow over the threads of the container. This will ensure that contaminents that may have existed from the opening are not consumed.



29

HurricanGuide2024.indd 29 2/29/2024 10:19:49 AM



PODS

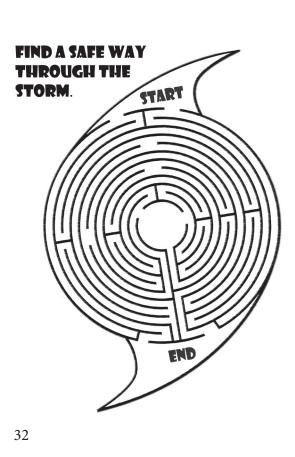
Local, state or federal agencies may initiate Points of Distribution (PODS). They will be strategically placed in locations affected by the storm to pass out water, food or other items to help people begin the recovery following the passage of the storm. Information on POD locations will be given to local media and the Okaloosa County Public Information Office.












GAMES

TIC-TAC-TOE



HURRICANE WORD SEARCH PUZZLE

E I I × I \times 0 0 S 0 Y T I Q R Z E E C I E 0 E W W D 0 E E R I Т I 0 D D 0 0 D E E Y Y L R R I 0 E G M I A т R N I G F Т 0 E S E Q

Cloud	Forecast	Rain	Thermometer
Convection	Generator	Safe	Thunder
Debris	Hurricane	Satellite	Tropical
Evacuation	Lightning	Shelter	Warning
Eye Wall	Matthew	Sky	Watch
Family Plan	Moisture	Storm	Wind
First Aid Kit	Power Outage	Surge	
Flashlight	Prepare	Temperature	
Flooding	Radar		





MYOKALOOSA.COM



Sign up for local weather alerts





Produced by Okaloosa County Public Information